

## Tawd Valley, Skelmersdale – adjacent to Glenburn Road – WN8 6

Yewdale, Skelmersdale - near Amphitheatre - WN8 6



## Glenburn Road, Stanley, Skelmersdale – heading to Houghtons Road – WN8 8





Pennylands, Skelmersdale – fields behind Woodrow – WN8 8

Kiln Lane, Pennylands, Skelmersdale - WN8 8



#### Spencers Lane, Digmoor, Skelmersdale – WN8 9



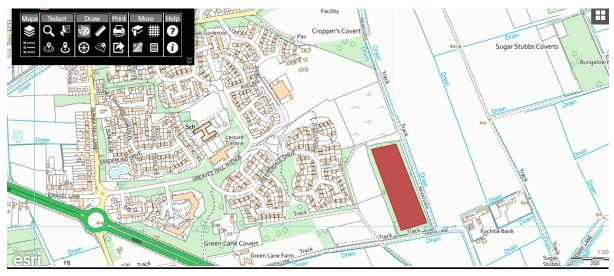
Delph Clough, Skelmersdale - adjacent to Tanhouse Road – WN8 6



# Briars Lane, Burscough – L40 5



#### Westerdale Drive, Banks - PR9 8



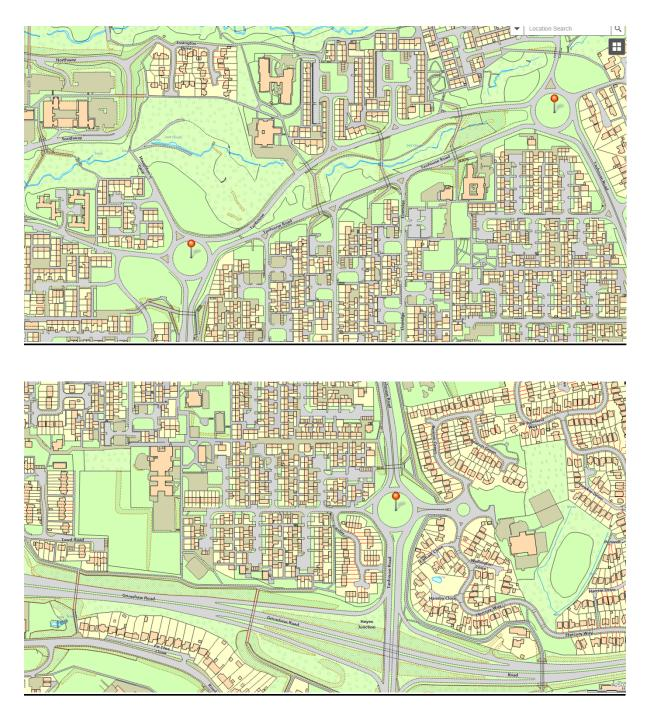
#### West End Field, Ormskirk – L39 1



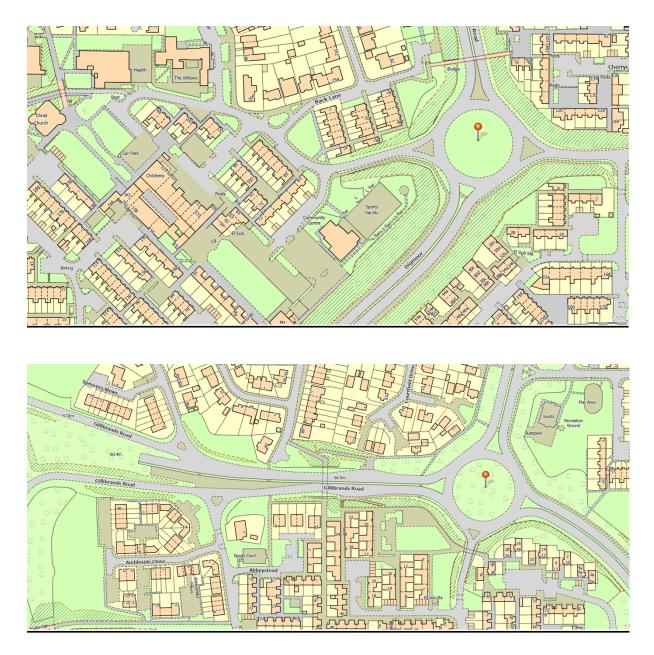
Hill Rise View, Aughton - adjacent to Northway - L39 3



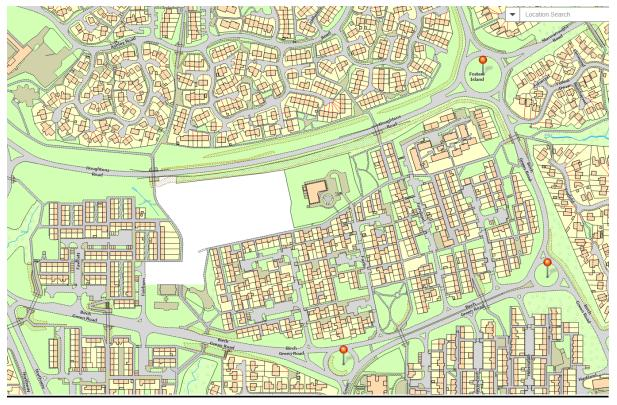
<u>Roundabouts</u> <u>Tanhouse, Skelmersdale – Elswick, Enstone and Egerton</u>



#### Digmoor, Skelmersdale – Birleywood and Abbeywood



# Birch Green, Skelmersdale – Stannanought Road, Birch Green Road and Fairhaven



Ashurst, Skelmersdale – Ashurst Road, Whalleys Road and Kestrel Park



Whalleys, Dalton – Beacon Lane and Oakhill Drive



Old Skelmersdale - Neverstitch Road and School Lane

